

# VOID NODE AVOIDENCE USING (AVN-AHH-VBF) AND (CoAVN-AHH-VBF) IN WSN FOR A CLOUD

S.Jegan<sup>1</sup> Assistant Professor/CSE UCE Villupuram L.Abirami<sup>2</sup> UG Student,. UCE Villupuram S.Jagadeeswari<sup>3</sup> UG Student UCE Villupuram

## **ABSTRACT:**

A vitality effective asset administration, void hub evasion is one of the key targets in the vitality compelled submerged remote sensor systems (UWSNs). In this paper, we propose two new steering conventions for the UWSN which is one of the end parts of a cloud. The principal convention is keeping away from void hub with versatile bounce by-jump vector based sending (AVN-AHH-VBF), and the second - is participation based AVN-AHH-VBF (CoAVN-AHH-VBF). In the two plans, sensor hubs forward information parcels in multi-bounce form inside a virtual pipeline. The hubs outside the pipeline don't forward information bundles toabstain from flooding in the system. At each bounce, sending toward void locale of the system is maintained a strategic distance from by using two jump data. Aftereffects of broad reproductions demonstrate that our proposed plots essentially enhance the system execution as far as conveyance proportion, vitality use and postponement as contrasted and the chose existing plan (AHH-VBF).

#### **KEYWORDS**:

Energy waste, void hole, pipeline, vector based forwarding, holding time, cooperative routing protocol, UWSNs.

# **1.** INTRODUCTION:

UWSN comprises of sensor hubs furnished with acoustic modems and a sink hub outfitted with both acoustic and radio modems. These systems are utilized for observing streams, lakes and seas. Application cases incorporate oceanographic information gathering, oil slick observing, military preparing, strategic reconnaissance, catastrophes counteractive action, undersea contamination

checking, submarine location, sea-going environment checking, and so forth . For the most part, acoustic waves are utilized for submerged correspondence. Nonetheless, the hindering idea of acoustic channel prompts high piece mistake rate (BER), low data transmission, high proliferation delay, and so forth. These difficulties prompt high vitality utilization of the system hubs, and low dependability of the got information. Arbitrary arrangement of hubs takes into consideration some piece of the submerged system zone to be less populated (low hub thickness), while leaving different parts more populated (high hub thickness). This arrangement strategy leaves organize regions inclined to void openings. In UWSNs, for the most part information bundles go from the base tied down source hubs to the on surface sink hubs. In this manner, the sensor hubs close to the sink are vigorously occupied with information transmission which brings about the void locales close to the sink. In such circumstances, no more information bundles can be effectively conveyed to the sink bringing about huge measure of vitality misfortune. Remote framework architects improve unwavering quality of the transmitted information by considering different procedures, for example, the quantity of copied information parcels at the collector hub. To accomplish spatial decent variety, Multiple-Input Multiple-Output (MIMO) and multi hub helpful transmission are proficient methodologies. Notwithstanding, the previous approach requires equipment at every hub with higher many-sided quality and cost. The later approach is refined by means of agreeable steering where different hubs are abused to transmit/transfer copied information parcels landing at the goal after some postponement.

In this paper, we propose two new directing plans for UWSNs: (I) co-agent CoAVN-AHH-VBF and



(ii) non-co-agent AVN-AHH-VBF [9]. The later plan has likewise been broke down with the Bit Error Rate (BER); so is given the name AVN-AHH-VBF-B. Both the plans maintain a strategic distance from the void hub by checking the status of a hub before transmitting the information parcel (utilizing two jump data). The proposed plots effectively select forwarder hubs on the bases of slightest profundity in the pipeline and locales towards goal (RTD) in the scope of the source hub. We likewise alter the holding time condition by observing the quantity of bounces to be crossed and the quantity of neighbors of a source hub in the system. Reproduction comes about demonstrate that the proposed plans perform superior to the chose existing plan regarding the chose execution measurements.

## 2. LITERATURE REVIEW:

1]Topology Control and Opportunistic Routing in Underwater Acoustic Sensor Networks

Underwater wireless sensor networks (UWSNs) are the enabling technology for a new era of underwater monitoring and actuation applications. However, there still is a long road ahead until we reach a technological maturity capable of empowering high-density large deployment of UWSNs. To the date hereof, the scientific community is yet investigating the principles that will guide the design of networking protocols for UWSNs. This is because the principles that guide the design of protocols for terrestrial wireless sensor networks cannot be applied for an UWSN since it uses the acoustic channel instead of radio-frequency-based channel. This thesis provides a general discussion for highfidelity and energy-efficient data collection in UWSNs. In the first part of this thesis, we propose and study the symbiotic design of topology control and opportunistic routing protocols for UWSNs. We propose the CTC and DTC topology control algorithms that rely on the depth adjustment of the underwater nodes to cope with the communication void region problem. In addition, we propose an analytical framework to study and evaluate our mobility-assisted approach in comparison to the classical bypassing and power control-based

approaches. Moreover, we develop the GEDAR routing protocol for mobile UWSNs. GEDAR is the first OR protocol employing our innovative depth adjustment-based topology control methodology to re-actively cope with communication void regions

2] VBF: Vector-Based Forwarding Protocol for Underwater Sensor Networks

In this paper, we tackle one fundamental problem in Underwater Sensor Networks (UWSNs): robust, scalable and energy efficient routing. UWSNs are significantly different from terrestrial sensor networks in the following aspects: low bandwidth, high latency, node float mobility (resulting in high network dynamics), high error probability, and 3dimensional space. These new features bring many challenges to the network protocol design of UWSNs. In this paper, we propose a novel routing protocol, called vector-based forwarding (VBF), aiming to provide robust, scalable and energy efficient routing. VBF is essentially a locationbased routing approach. No state information is required on the sensor nodes and only a small fraction of the nodes are involved in routing. Moreover, packets are forwarded in redundant and interleaved paths, which add robustness to VBF. Further, we develop a localized and distributed self-adaptation algorithm, which helps to enhance the performance of VBF. The self-adaptation algorithm allows the nodes to weigh the benefit to forward packets and reduce energy consumption by discarding the low benefit packets. We evaluate the performance of VBF through extensive simulations. Our experiment results show that for networks with small or medium node mobility (1 m/s-3 m/s), VBF can effectively accomplish the goals of robustness, energy efficiency, and high success of data delivery.

3] Improving the Robustness of Location-Based Routing for Underwater Sensor Networks

This paper investigates a fundamental networking problem in underwater sensor networks: robust and energyefficient routing. We present an adaptive location-based routing protocol, called hop-by-hop vector-based forwarding (HH-VBF). It uses the notion of a "routing vector" (a



с

vector from the source to the sink) acting as the axis of the "routing pipe", similar to the vector based forward (VBF) routing in . Unlike the original VBF approach, however, HH-VBF suggests the use of a routing vector for each individual forwarder in the network, instead of a single network-wide source-to-sink routing vector. By the creation of the hop-by-hop vectors, HH-VBF can overcome two major problems in VBF: (1) too small data delivery ratio for sparse networks; (2) too sensitive to "routing pipe" radius threshold. We conduct simulations to evaluate HH-VBF, and the results show that HH-VBF yields much better performance than VBF in sparse networks. In addition, HH-VBF is less sensitive to the routing pipe radius threshold. Furthermore, we also analyze the behavior of HH-VBF and show that assuming proper redundancy and feedback techniques, HH-VBF can facilitate the avoidance of any "void" areas in the network.

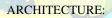
## 3. EXISTING SYSTEM:

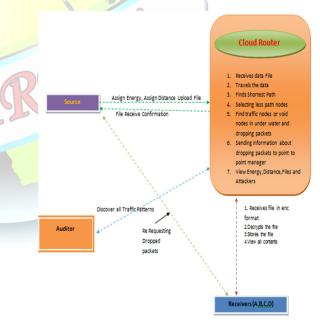
The majority of the related works block the vagueness of nature by expecting that malignant dropping is the main wellspring of parcel misfortune, so that there is no compelling reason to represent the effect of connection mistakes. Then again, for the modest number of works that separate between connect mistakes and vindictive parcel drops, their recognition calculations as a rule require the quantity of malignantly dropped bundles to be essentially higher than interface blunders, keeping in mind the end goal to accomplish a satisfactory location precision. Depending on how much weight a discovery calculation provides for interface mistakes in respect to malevolent bundle drops, the related work can be characterized into the accompanying two classifications. The first classification goes for high pernicious dropping rates, where most (or every single) lost parcel are caused by noxious dropping. The second classification focuses on the situation where the quantity of malevolently dropped bundles is altogether higher than that caused by connect blunders, however the effect of

onnection	mistakes	is	non-unimportant.
Parameters			Values
Total number of nodes		1	150 - 600
Node deployment		random	
Number of sinks			1
Coordinates of sink		(50	00,5000,0m)
Network dimension		10 km x 10 km x 10 km	
Maximum transmission range			2 km
Transmitting power		90	dB re µ Pa
Receiving power		10	dB re µ Pa
Data rate			16 kbps
BER threshold			0.50
Data packet size			888 bits

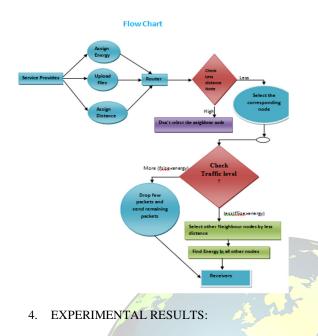
# DISADVANTAGES OF EXISTING SYSTEM:

- ✓ More Packet drops.
- ✓ Hard to discover void hubs in submerged.
- No greater security in the current framework.

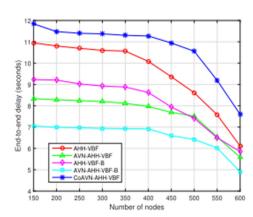






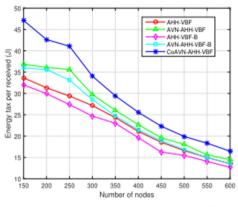


In the proposed framework, the framework proposes two new directing plans for UWSNs: (I) co-agent CoAVN-AHH-VBF and (ii) non-coagent





AVN-AHH-VBF.



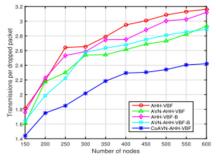


The later plan has additionally been broke down with the Bit Error Rate (BER); so is given the name AVN-AHH-VBF-B. Both the plans stay away from the void hub by checking the status of a hub before transmitting the information bundle (utilizing two jump data). The proposed plots productively select forwarder hubs on the bases of minimum profundity in the pipeline and locales towards goal (RTD) in the scope of the source hub.The proposed framework likewise adjusts the holding time condition by observing the quantity of bounces to be crossed and the quantity of neighbors of a source hub in the system. Reenactment comes about demonstrate that the proposed plans perform superior to the chose existing plan as far as the chose execution measurements.

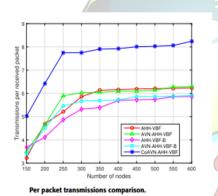


ADVANTAGES OF PROPOSED SYSTEM: The proposed is more productive because of Secure conventions for vitality proficiency.

✓ The framework is more secure because of absence of bundle drops keeping away from systems.



Transmissions on dropped packet comparison.



15~)

#### 5. CONCLUSION:

In this work, we have proposed two new plans for submerged remote sensor systems (UWSNs): maintaining a strategic distance from void hub versatile bounce by-jump vector based sending (AVN-AHH-VBF) and collaboration based CoAVN-AHH-VBF (CoAVN-AHH-VBF). All the more particularly, this paper contributed in three perspectives: vitality productive forwarder choice while staying away from void locales in the system, appropriate holding time computation, and bit blunder rate BER minimization. Our forwarder system brought about high determination conveyance proportion (DR) even in scanty system conditions. The holding time is limited per effective parcel by utilizing our defined . Recreation comes about demonstrate that the two plans are proficient as far as vitality utilization cost per dropped bundle, postponement and DR. However, the vitality consumption of CoAVN-AHH-VBF is relative per got bundle, this has been repaid by sparing vitality on each dropped parcel. The proposed non-helpful plan is generally proficient as far as deferral and vitality consumption, and the proposed agreeable plan is moderately productive as far as vitality use and DR.

#### **REFERENCES:**

[1] E. Felemban, F. K. Shaikh, U. M. Qureshi, A. A. Sheikh, and S. B. Qaisar, "Underwater sensor network applications: A comprehensive survey," Int. J. Distrib. Sensor Netw., vol. 2015, Sep. 2015, Art. no. 896832.

[2] R. W. Coutinho, A. Boukerche, L. F. Vieira, and A. A. Loureiro, "Geographic and opportunistic routing for underwater sensor networks," IEEE Trans. Comput., vol. 65, no. 2, pp. 548–561, Feb. 2016.

[3] K. Latif, N. Javaid, A. Ahmad, Z. A. Khan, N. Alrajeh, and M. I. Khan, "On energy hole and coverage hole avoidance in underwater wireless sensor networks," IEEE Sensors J., vol. 16, no. 11, pp. 4431–4442, Jun. 2016.

[4] S. Ahmed et al., "Co-UWSN: Cooperative energy-efficient protocol for underwater WSNs," Int. J. Distrib. Sensor Netw., vol. 11, no. 4, Sep. 2015, Art. no. 891410.

[5] P. Xie, J. Cui, and L. Lao, "VBF: Vectorbased forwarding protocol for underwater sensor networks," in Proc. Int. Conf. Res. Netw., 2006, pp. 1216–1221.

[6] N. Sun, G. Han, T. Wu, J. Jiang, and L. Shu, "A reliable and energy efficient VBF-improved cross-layer protocol for underwater acoustic sensor network," in Proc. 11th Int. Conf. Heterogeneous Netw. Quality Rel., Sep. 2015, pp. 44–49.



[7] N. Nicolaou, A. See, P. Xie, J. Cui, and D. Maggiorini, "Improving the robustness of location-based routing for underwater sensor networks," in Proc. Eur. OCEANS, 2007, pp. 1–6.

[8] H. Yu, N. Yao, and J. Liu, "An adaptive routing protocol in underwater sparse acoustic sensor networks," Ad Hoc Netw., vol. 34, pp. 121–143, Nov. 2015.

[9] T. Hafeez, N. Javaid, A. R. Hameed, A. Sher, Z. A. Khan, and U. Qasim, "AVN-AHH-VBF: Avoiding void node with adaptive hopby-hop vector based forwarding for underwater wireless sensor networks," in Proc. 10th Int. Conf. Innov. Mobile Internet Services Ubiquitous Comput. (IMIS), Fukuoka, Japan, Sep. 2016, pp. 49–56, doi: 10.1109/IMIS.2016.131.

[10] A. Wahid, S. Lee, H.-J. Jeong, and D. Kim, "Eedbr: Energy-efficient depthbased routing protocol for underwater wireless sensor networks," in Proc. Adv. Comput. Sci. Informat. Technol., Sep. 2011, pp. 223–234.